

Novar Wind Farm Extension - Operational 18.14 Km


Novar Wind Farm - Operational 17.36 Km

Yellow Wells - Operational 12.35 Km

Belladrum Kiltarlity - Consented 32.60 Km


Auchmore - Operational 25.87 Km



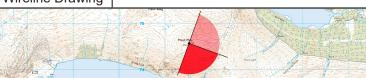












OS reference: Eye Level: Direction of view: Distance to Development: 251526 874568 737m AOD

Horizontal field of view: Principal distance:

90° cylindrical projection) Camera:

Date and time:

Nikon D750 50mm (Nikon AF 50mm f/1.4) 1.5m AGL 31/08/2018 11:44



Figure: 4.23d
Viewpoint 16: Summit of Meall Mor

Bhlaraidh Wind Farm - Operational 54.22 Km

Kirkan Wind Farm Environmental Impact Assessment Report